

Figure 6.40 (sheet A) Viewpoint 9: A70 east of Monksfoot Bridge HAGSHAW HILL WIND FARM REPOWERING






Viewpoint InformationDistance to nearest turbine: 1172m (TOS Reference: E 278760, N 628789Bearing to centre of photograph: 18° Ground level: 232m (AOD)

Distance to nearest turbine: 1172m (T1)

Angle of view: 90° (cylindrical) Principal distance: 500mm

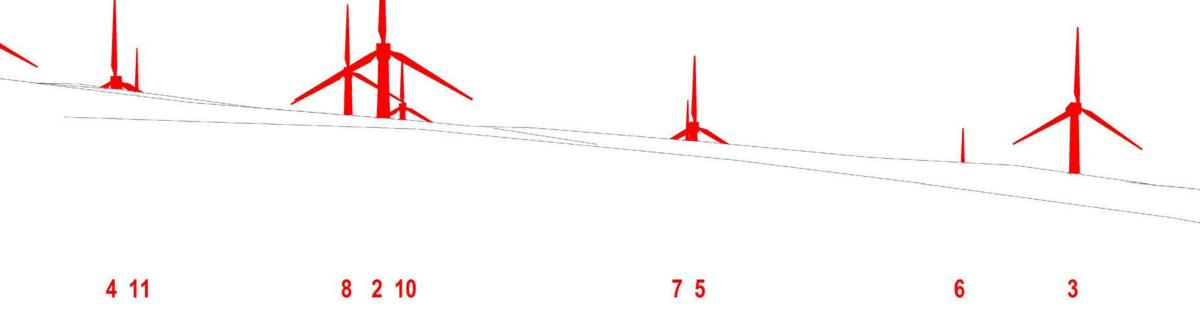
**Camera:** Canon EOS 5D Mark III **Lens:** 50mm Fixed Focal Lens Height: 1.5m Date & Time: 26/07/2018 11:45



		1		
Galawhistle				
	13	1	12	9
Cumulative Wireline Drawing				


Figure 6.40 (sheet B) **Viewpoint 9: A70 east of Monksfoot Bridge** HAGSHAW HILL WIND FARM REPOWERING



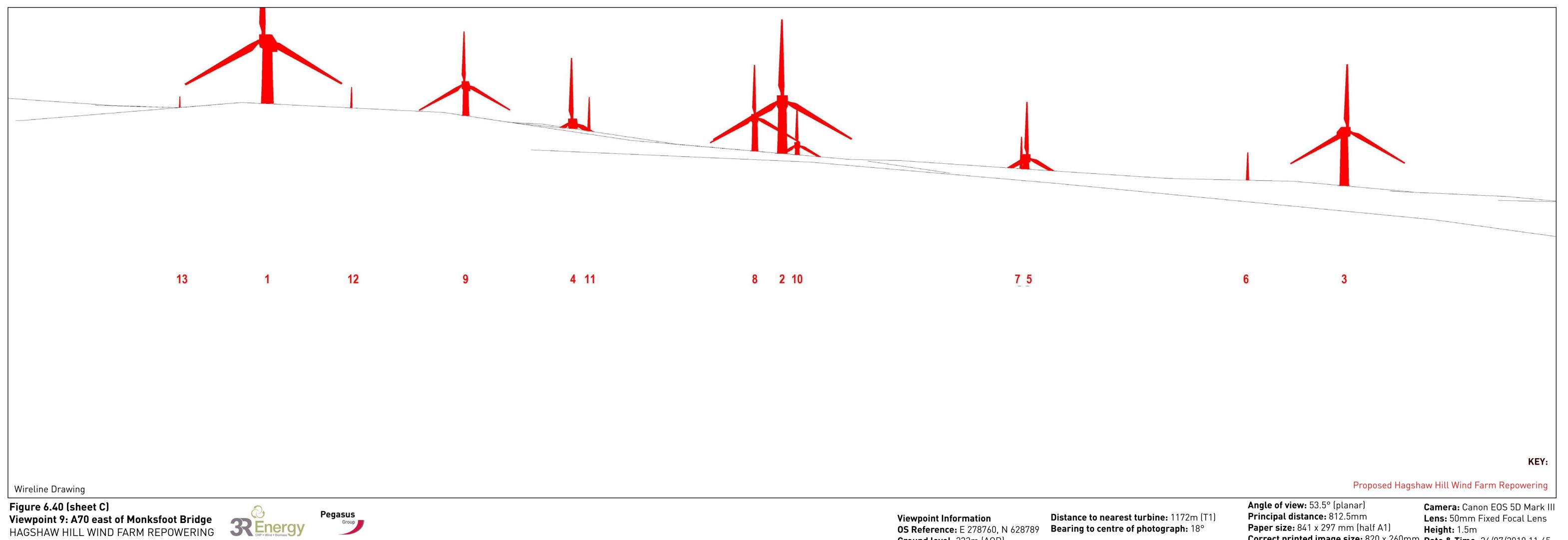


Viewpoint Information **OS Reference:** E 278760, N 628789 Ground level: 232m (AOD)

**Distance to nearest turbine:** 1172m (T1) Bearing to centre of photograph: 18°



**Height:** 1.5m **Date & Time:** 26/07/2018 11:45





**OS Reference:** E 278760, N 628789 **Bearing to centre of photograph:** 18° Ground level: 232m (AOD)

Paper size: 841 x 297 mm (half A1)Height: 1.5mCorrect printed image size: 820 x 260mmDate & Time: 26/07/2018 11:45



**Figure 6.40 (sheet D) Viewpoint 9: A70 east of Monksfoot Bridge** HAGSHAW HILL WIND FARM REPOWERING





Viewpoint InformationDistance to nearest turbine: 1172m (TOS Reference: E 278760, N 628789Bearing to centre of photograph: 18° Ground level: 232m (AOD)

Distance to nearest turbine: 1172m (T1)

Angle of view: 53.5° (planar) Principal distance: 812.5mm Paper size: 841 x 297 mm (half A1) Paper size: 841 x 297 mm (half A1)Height: 1.5mCorrect printed image size: 820 x 260mmDate & Time: 26/07/2018 11:45

Camera: Canon EOS 5D Mark III Lens: 50mm Fixed Focal Lens